APPENDIX 2

Proposed Subdivision for Lease Purposes

WARNING: Creasing or folding will lead to rejection

DEPOSITED PLAN ADMINISTRATION SHEET Sheet 1 of 2 sheet(s)					
Office Use Only Registered:	Office Use Only				
Title System:	DP				
Purpose:	7th Nov., 2012				
	7 til 140v., 2012				
PLAN OF	LGA: MID-WESTERN REGIONAL				
PROPOSED SUBDIVISION FOR	Locality: AARONS, PASS, CRUDINE,				
LEASE PURPOSES OF	Parish:				
SEE SCHEDULE ON SHEET 2	County:				
	Gounty.				
Crown Lands NSW/Western Lands Office Approval	Survey Certificate				
I,(Authorised Officer) in approving this plan certify that all necessary approvals in regard to the	of RYGATE & COMPANY PTY. LIMITED, SYDNEY				
allocation of the shown herein have been given.	a surveyor registered under the Surveying and Spatial Information Act 2002, certify that :				
Signature:	*(a) The land shown in the plan was surveyed in accordance with the				
Date: File Number:	Surveying and Spatial Information Regulation 2012, is accurate				
Office:	and the survey was completed on				
	*(b) The part of the land shown in the plan (*being/*excluding ^)				
Subdivision Certificate	was surveyed in accordance with the Surveying and Spatial Information Regulation 2012, is accurate and the survey was completed on, the part not surveyed was compiled in accordance with the Regulation.				
* Authorised Person/*General Manager/*Accredited Certifier, certify that the provisions of s.109J of the Environmental Planning and Assessment Act 1979 have been satisfied in relation to the proposed	*(c) The land shown in this plan was compiled in accordance with the Surveying and Spatial Information Regulation 2012.				
subdivision, new road or reserve det out herein.	Signature : Date :				
Signature :	Surveyor ID :				
Accreditation number :	Datum Line :				
Consent Authority :	Type: *Urban/*R ural				
Date of endorsement :	The terrain is *Level-Undulating / *Steep-Mountainous-				
Subdivision Certificate number :	* Strike through if inapplicable.				
File number :	^ Specify the land actually surveyed or specify any land shown in the plan that				
* Strike through if inapplicable.	is not the subject of the survey				
Statements of intention to dedicate public roads, public reserves and drainage reserves.	Plans used in preparation of survey/compilation				
	If anger in inqufficient continue on DI AM FORM CA				
Signatures, Seals and Section 88B Statements should appear on	If space is insufficient continue on PLAN FORM 6A				
Signatures, Seals and Section 888 Statements should appear on PLAN FORM 6A	Surveyors Reference: 75595				

PLAN FORM 6A (2012)

WARNING: Creasing or folding will lead to rejection

DEPOSITED PLAN ADMINISTRATION SHEET

Office Use Only

Sheet 2 of 2 sheet(s)

Office Use Only

Registered:

PLAN OF PROPOSED SUBDIVISION FOR LEASE PURPOSES OF

Date of Endorsement :

Subdivision Certificate number : .	

SEE SCHEDULE BELOW

DP

7th Nov., 2012

This sheet is for the provision of the following information as required :

- A schedule of lots and addresses See 60(c) SSI Regulation 2012
- Statements of intention to create and release affecting interests in accodance with section 88B Conveyancing Act 1919
- Signatures and seals see 195D Conveyancing Act 1919
- Any information which cannot fit in the appropriate panel of sheet 1 of the administration sheets.

PROPOSED SUBDIVISION FOR LEASE PURPOSES						
LOT	PLAN	LOT	PLAN	LOT	PLAN	
100	D.P.756878	171	D.P.756913	39	D.P.756913	
35	D.P.756878	162	D.P.756913	125	D.P.756913	
17	D.P.756878	179	D.P.756913	46	D.P.756913	
161	D.P.756878	211	D.P.756913	37	D.P.756913	
76	D.P.756878	195	D.P.756913	38	D.P.756913	
97	D.P.756878	141	D.P.756913	53	D.P.756913	
1	D.P.734393	197	D.P.756913	127	D.P.756913	
113	D.P.756878	214	D.P.756913	100	D.P.756913	
209	D.P.756913	156	D.P.756909	27	D.P.755792	
218	D.P.756913	199	D.P.756913	2	D.P.740568	
120	D.P.756900	18	D.P.756913	1	D.P.1097478	
13	D.P.756913	8	D.P.756913	62	D.P.755792	
160	D.P.756913	57	D.P.756913	81	D.P.755792	
98	D.P.756913	134	D.P.756913	44	D.P.755792	
159	D.P.756913	135	D.P.756913	63	D.P.755792	
12	D.P.756913	210	D.P.756913	64	D.P.755792	
10	D.P.756913	190	D.P.756913	65	D.P.755792	
184	D.P.756913	137	D.P.756913	79	D.P.755792	
165	D.P.756913	136	D.P.756913	45	D.P.755792	
185	D.P.756913	27	D.P.756913	46	D.P.755792	
123	D.P.756913	202	D.P.756913	88	D.P.755792	
188	D.P.756913	24	D.P.756913	89	D.P.755792	
129	D.P.756913	17	D.P.756913	1	D.P.870385	
169	D.P.756913	36	D.P.756913	101	D.P.755792	
177	D.P.756913	35	D.P.756913			
173	D.P.756913	47	D.P.756913			

If space is insufficient use additional annexure sheet

75595 Surveyors Reference:

PLAN OF PROPOSED SUBDIVISION FOR

LEASE PURPOSES OF

SEE SCHEDULE ABOVE

Surveyor:

Date of Survey:

Surveyor's Ref: 75595

177 D.P.756913 35

LGA: MID-WESTERN REGIONAL

Locality : AARONS PASS, CRUDINE, PYRAMUL, SALLYS FLAT Subdivision No:

Lengths are in metres. Reduction Ratio 1:60000

173 D.P.756913 47 D.P.756913

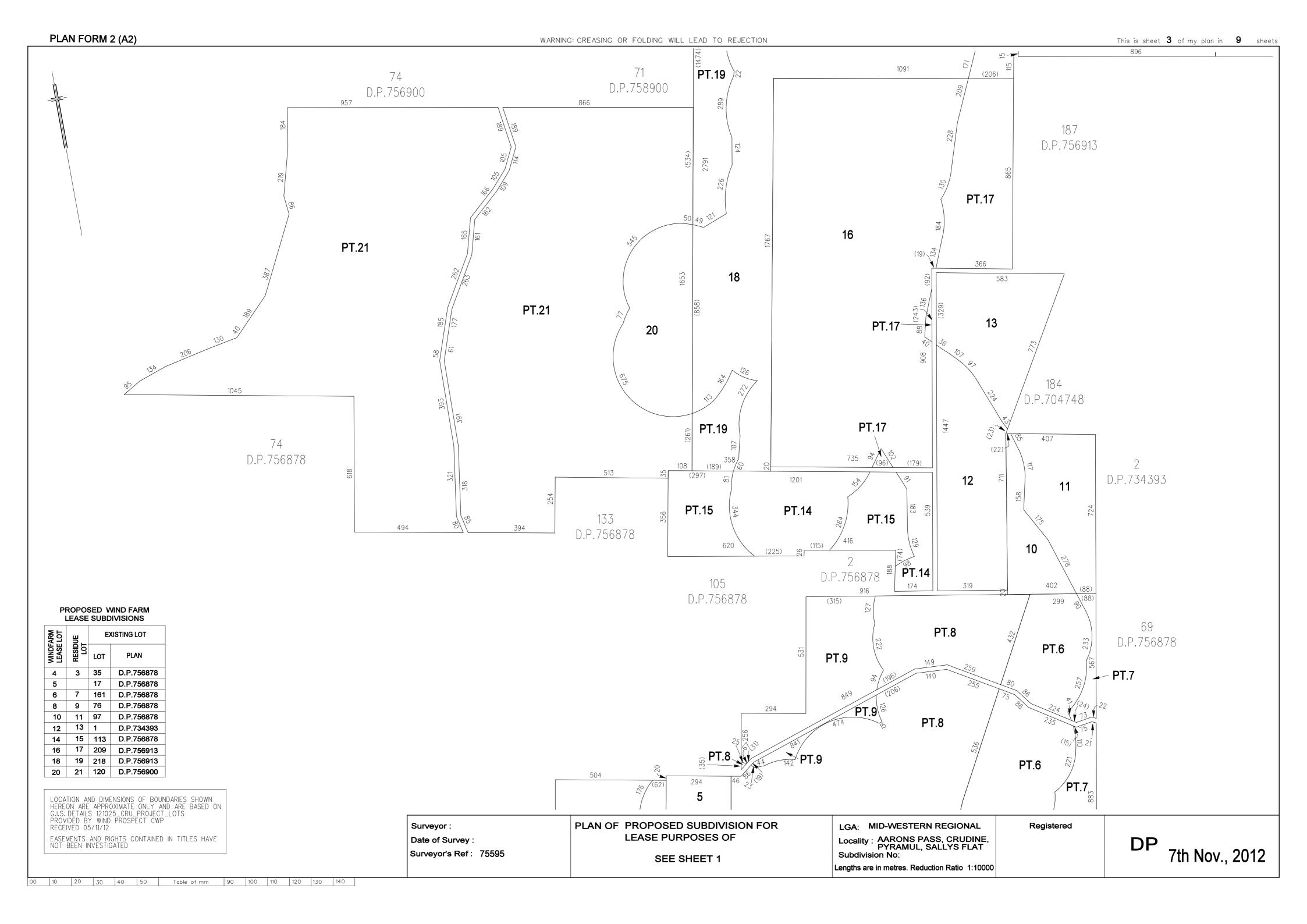
D.P.756913

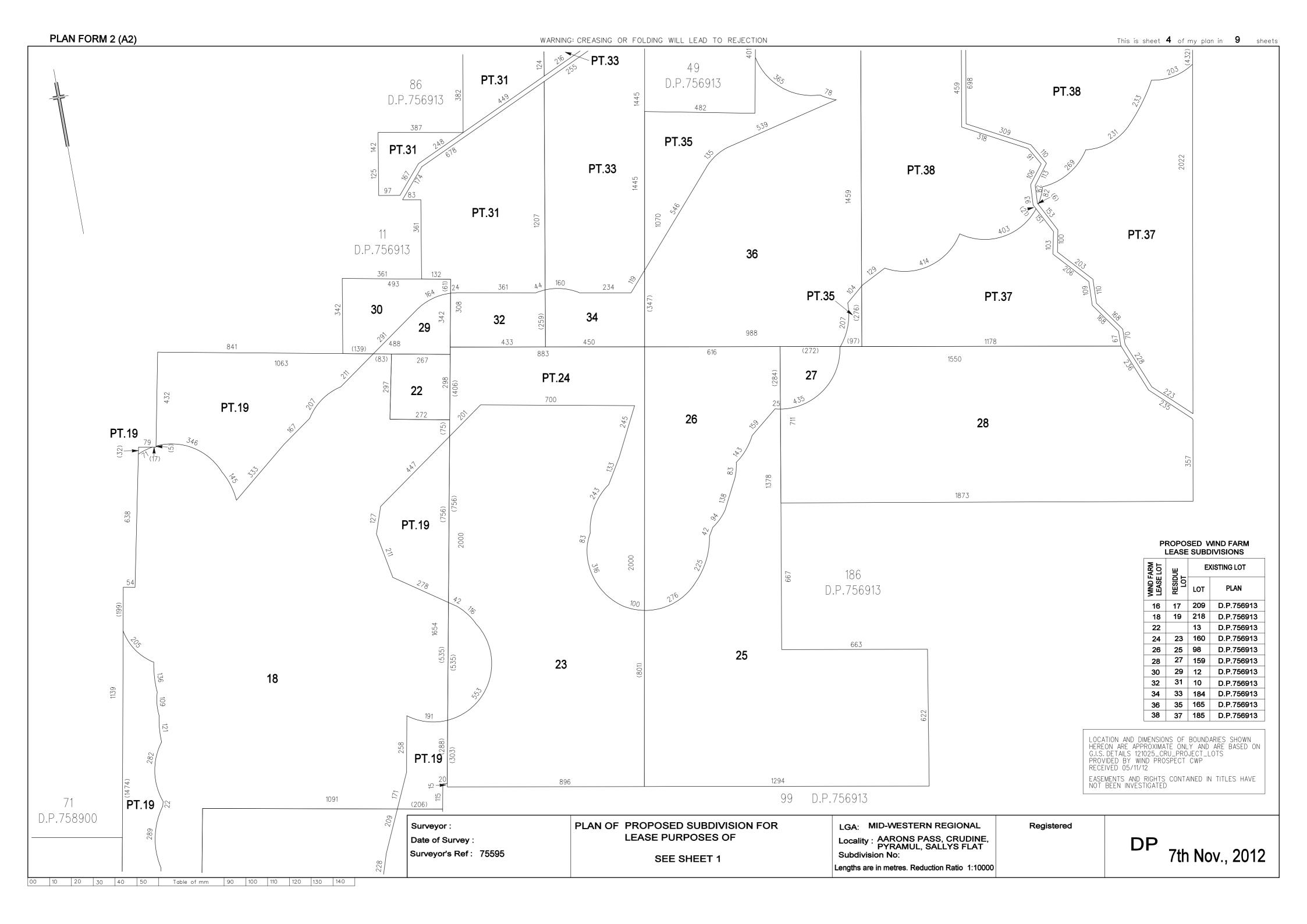
DP 7th Nov., 2012

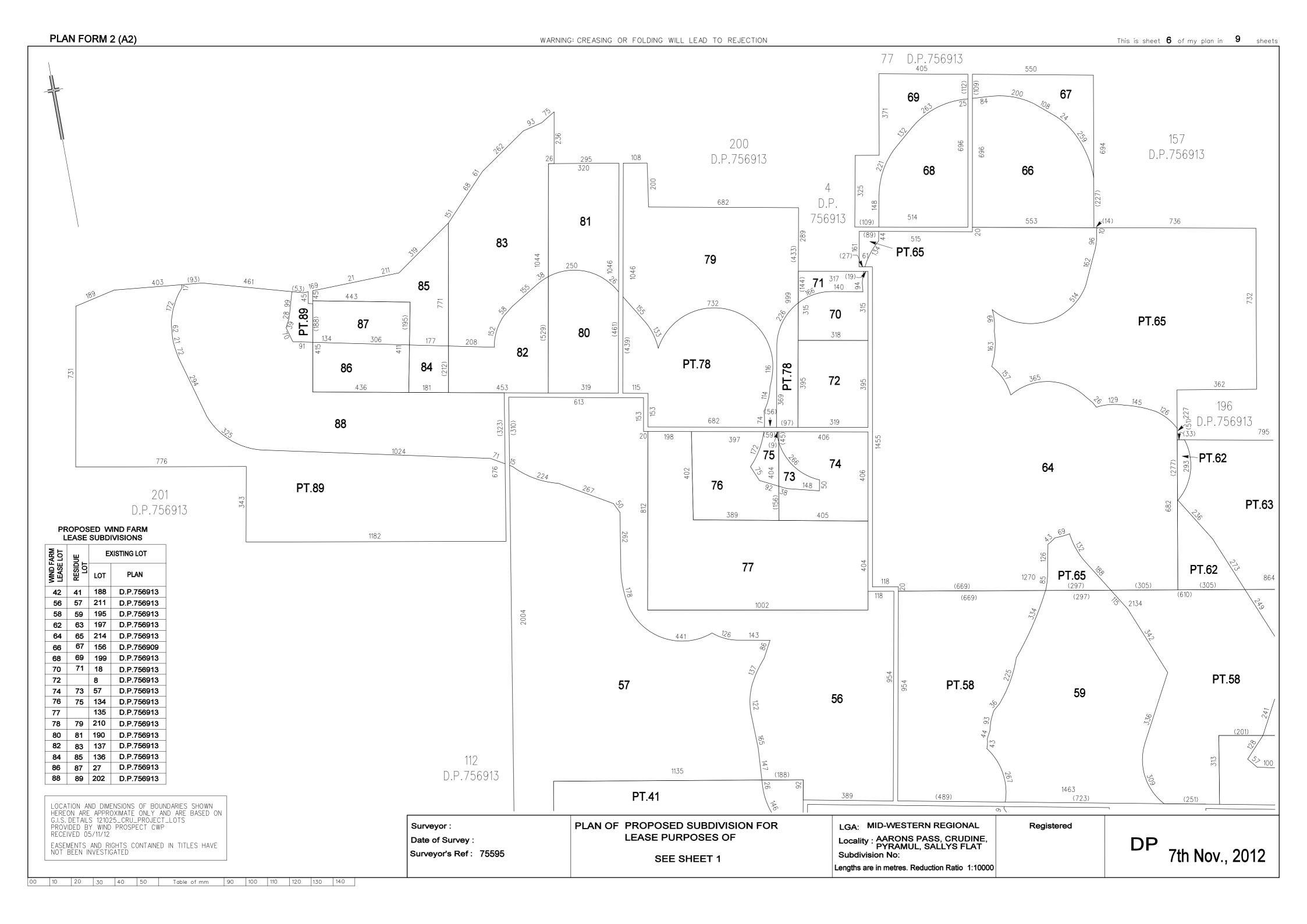
Registered

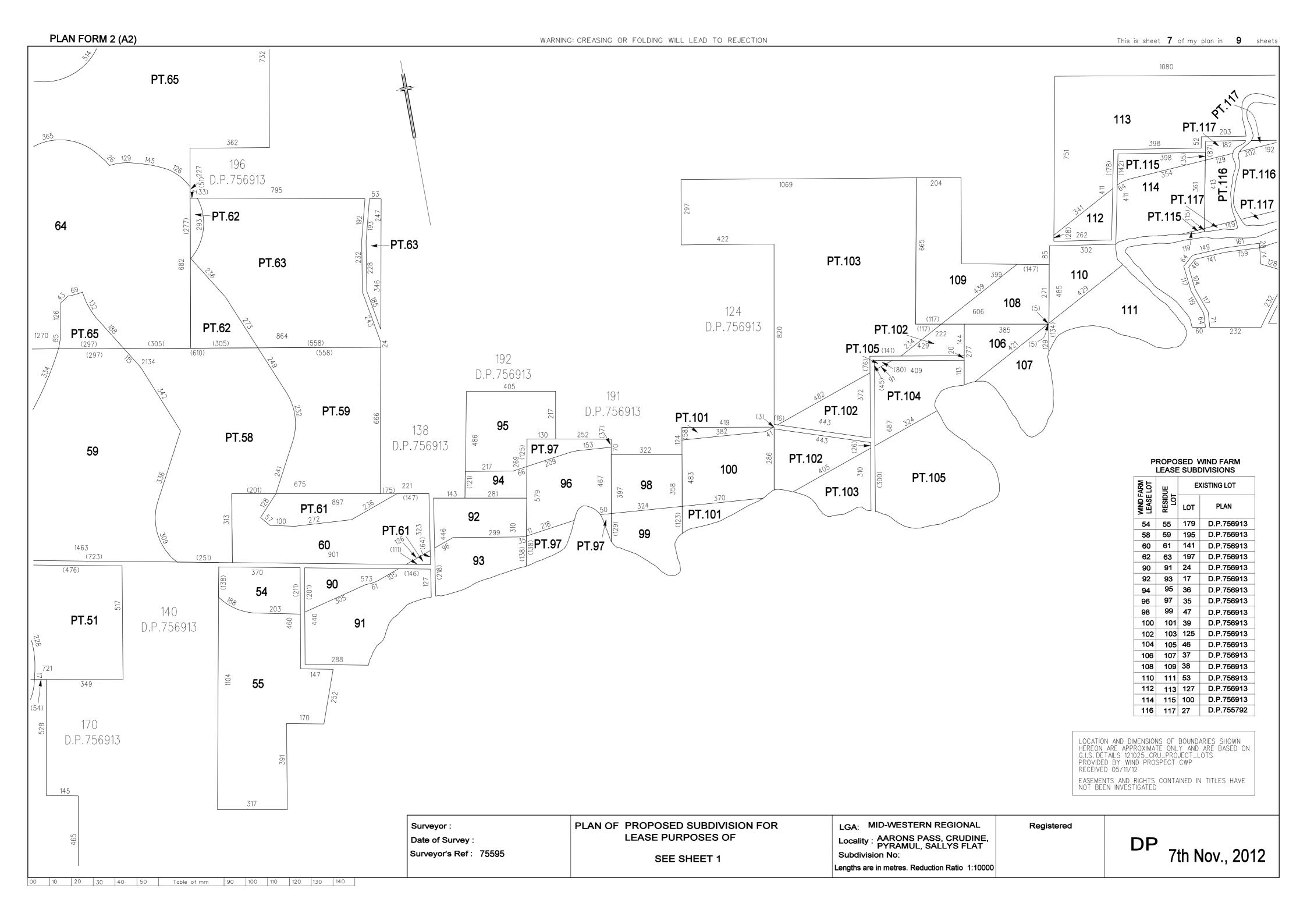
00 10 20 30 40 50 Table of mm 90 100 110 120 130 140

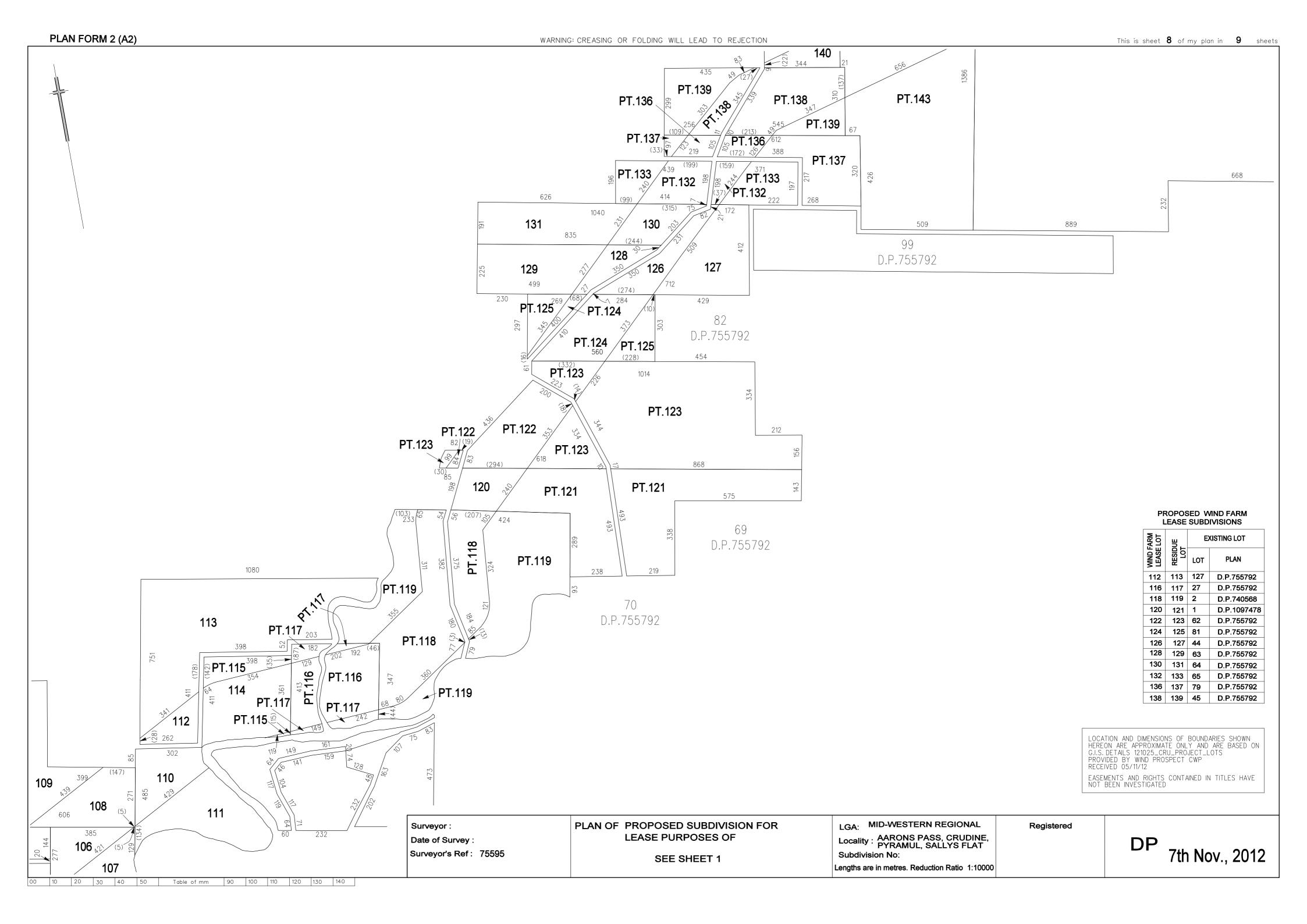
SHEET 2











SEE SHEET 1

Subdivision No:

Lengths are in metres. Reduction Ratio 1:10000

Surveyor's Ref: 75595

499

269/

429

 Table of mm
 90
 100
 110
 120
 130
 140

230

00 10 20 30 40 50